

Scheduled Castes & Scheduled Tribes Research and Training Institute (SCSTRTI) Bhubaneswar - 751003

PRIMITIVE TRIBAL GROUPS OF ORISSA

Foreword

Among 62 Scheduled Tribes of Orissa spread across the length and breadth of the State there are 13 Ethno-Cultural Vulnerable Tribal Groups identified as Primitive Tribal Groups (PTGs). Each such group constitutes culturally homogeneous segment of the tribal population in the State.

The PTGs live in their remote mountainous habitats in a state of relative in helped them to preserve their cultural identities manifested in their diverse by style of personal adornments, subsistence activities, magico-religious belief social organization and colourful folk traditions of arts, crafts, songs, dance other side, their pace of change has remained slower and their level of development their brethren belonging to other tribal communities. This situate attention for their development.

Since the 5th Plan with the implementation of Tribal Sub Plan (TSP) applean identified in different interior pockets in the State of Orissa during and 17 Micro Projects are functioning in these areas to bring about their all SCSTRTI is entrusted with the responsibility of preparation of database these Micro Projects for the development of PTGs during successive Plan Five Year Plan it has prepared Conservation-cum-Development socio-economic upliftment of the PTGs which has been submitted to C time for approval and sanction of funds. During 11th Plan period emphasement of the PTGs while the best elements of their pristing

Plan periods evelopment. The plans for the 11th lans for the ent of India in been given to

on that has

ges, unique

asic. On the

lower than

for special

To disseminate information on the culture and development of these 13 PTGs, SCSTRTI has prepared this colourful document. Dr. A.B. Ota, Director, Sri S.C. Mohanty, Research Officer, Sri T. Sahoo, Research Officer and Sri B. N. Mohanty, Statistician have put all out efforts to bring out this booklet. I hope learned readers will find this book useful.

Commissioner – cum- Secretary
ST & SC Development Department
Government of Orissa

PRIMITIVE TRIBAL GROUPS OF ORISSA

A. B. OTA
S. C. MOHANTY
T. SAHOO
B. N. MOHANTY

SCHEDULED CASTES & SCHEDULED TRIBES
RESEARCH AND TRAINING INSTITUTE
CRPF Square, Bhubaneswar – 751003

2008

Introduction

Among hundreds of tribal communities living across the length and breadth of our country, there are some groups who are relatively isolated, archaic, vulnerable, relatively deprived and economically backward. They have been identified and designated as *Primitive Tribal Groups (PTGs)* for the purpose of providing special attention for development.

STRUGGLE FOR EXISTENCE:

- PTGs are diverse in character.
- They live in different geo-physical environments in interior pockets.
- Their remote habitats lack required minimum administrative set up and infrastructure back.
- They may languish in very fragile conditions of backwardness and deprivation.
- Their traditional means of sustenance are declining. They are more vulnerable to food the parity, malnutrition and ill-health.
- Their socio-economic condition and educational status are much worse than other trib
- Their needs and problems are different from other scheduled tribe communities deserve special attention.

With the adoption of the Tribal Sub Plan (TSP) approach since the 5th Five Year Plan, and State Governments have taken steps to identify the PTGs in different parts of the organization and implement special schemes and programmes for their development

CRITERIA FOR IDENTIFICATION OF PTGS:

Government of India has adopted the term Primitive Tribal Group (PTG) for the purpose of constant and identification of a tribe or a section of it basing upon the following main criteria.

- Relative physical isolation
- Stagnant or diminishing population
- Very low level of literacy
- Low level of technology associated with pre-agricultural stage (hunting, food gathering and shifting cultivation) of economy.

PTGS IN INDIA

There are 75 PTGs distributed in 14 undivided States and 1	States / UT
Union Territory of Andaman &	Andhra Prades
Nicober Islands. Ministry of	Bihar
Social Justice and Empower-	Gujurat
ment, Government of India estimated their number to be	Karnatak
around 1.36 million, which	Kerala
accounts for about 2% of the	Madhya prades
total S.T. population of India in	Maharashtra
2001.	Manipur

States / UTs	No. of PTGs	States / UTs	No. of PTGs
Andhra Pradesh	12	Orissa	13
Bihar	har 9 Rajasthan		1
Gujurat	ujurat 5 Tamil Nadu		6
Karnatak	2	Tripura	1
Kerala	5	Uttar Pradesh	2
Madhya pradesh	7	West Bengal	3
Maharashtra	3	Andaman & Nicobar (UT)	5
Manipur	1	TOTAL	75

Source: Annual Report (2001-02 & 2005-06), Govt. of India, Ministry of Tribal Affairs

PTGS IN ORISSA

Orissa has the distinction of having the largest number of PTGs (13) among all the States and Union Territories of India. They are the Bonda, Birhor, Didayi, Paudi Bhuyan Lanjia Saora, Hill Kharia, Mankirdia Kutia Kondh, Dongria Kondh, Juang, Chuktia Bhunjia, Lodha and Saora.

IDENTIFICATION OF PTGS IN ORISSA IN DIFFERENT PLAN PERIODS

SI, No.	Plan Period	Year	PTGs	
1.	5th Five Year Plan	1974-79	Bonda	
2	Plan Holiday	1979-80	Juang, Lanjia Saora, Kutia Kondh, Dongria Kondh, Saora, Paudi Bhuyan, Birhor	
3.	7" Five Year Plan	1985-90	Didayi, Hill Kharia, Mankirdia, Lodha	
4	8° Five Year Plan	1992-97	Chuktia Bhunjia	

CLASSIFICATION OF PTGs

In different Geo- Physical Zones

Geo - Physical Zones	PTGs
Northern Plateau	Juang, Paudi Bhuyan, Lodha, Mankirdia, Birhor, Hill-Kharia.
Eastern Ghats Region	Saora, Kutia Kondh, Dongria Kondh, Lanjia Saora, Bonda, Didayi, Chuktia Bhunjia

Ethno-Linguistic identity

Linguistic Groups	Ethnic Speakers
• Indo – Aryan	Paudi Bhuyan, Lodha.
Dravidian	Chuktia Bhunjia, Dongria Kondh, Kutia Kondh, Didayi.
Austro-Asiatic/Munda	Birhor, Bonda, Juang, Saora, Lanjia Saora, Mankirdia, Hill Khas

Techno-Economic Stages

Techno-Economic	PTGs
Hunter-Gatherers	Birhor, Mankirdia, Hill-Kharia
Shifting Cultivators	Bonda, Didayi, Dongria Kondh, Kutia Kondh, Juang, Lanjia Bhuyan. Saora
Terrace Cultivators	Saora, Lanjia Saora
Settled Cultivators	Lodha, Chuktia Bhunjia

In TSP & Non-TSP Areas

Areas	PTGs	
TSP Areas	Bonda, Birhor, Didayi, Dongria Kondh, Hill Kharia, Juang, Lanjia Saora, Lodha, and Mankirdia	Kondh,
Both In TSP & Non-TSP Areas	Paudi Bhuyan, Saora	
Non-TSP Areas	Chuktia Bhunjia	

Paudi

Administrative Zone - wise

Zone	Districts having PTGs	
Western	Kalahandi, Nuapada, Sundargarh, Deogarh, Angul	
 Northern 	Mayurbhanj, Keonjhar	
Southern	Malkangiri, Rayagada, Phulbani, Gajpati, Ganjam	

Establishment of Micro Projects (PTG-Wise)

Name of the PTG	Plan Period	Name and address of the Micro Project	Part of blocks covered	District	Establishmen year
Lodha	7th Five Year Plan 1985-90	Lodha Development . Agency, Moroda	Suliapada & Moroda	Mayurbhanj	1985-86
Hill Kharia / Mankirdia / Birhor	7th Five Year Plan 1985-90	Hill-Khadia & Mankirdia Development Agency, Jashipur	Karanjia & Jashipur	Mayurbhanj	1986-87
Paudi Bhuyan	Annual Plan 1979-80	Paudi Bhuyan Development Agency, Khutgaon.	Lahunipada	Sundargarh	1978-79
Diluyari	Annual Plan 1979-80	Paudi Bhuyan Development Agency, Jamardihi*	Pallahara	Angul	1978-79
	8 th Five Year Plan 1992-97	Paudi Bhuyan Development Agency, Rugudakudar.*	Barkote	Deogarh	1993-94
Juang	Annual Plan 1979-80	Juang Development Agency, Gonasika.	Banspal	Keonjhar	1978-79
Kutia	5" Five Year Plan 1979-80	Kutia Kondh Development Agency, Belghar.	Tumudibandh	Kandhamal	1978-79
Kondh	7th Five Year Plan 1985-90	Kutia Kondh Development Agency, Lanjigarh.	Lanjigarh	Kalahandi	1986-87
Dongria	Annual Plan 1979-80	Dongria Kondh Development Agency, Kurli, Chatikona.	Bissam Cuttack & Muniguda	Rayagada	1978-79
Kondh	7º Five Year Plan 1985-90	Dongria Kondh Development Agency, Parsali.	K. Singhpur	Rayagada	1987-88
Saora	Annual Plan 1979-80	Saora Development Agency, Chandragiri.	Mohana	Gajapati	1978-79
	Annual Plan 1979-80	Tumba Development Agency, Tumba*.	Patrapur	Ganjam	1978-79
Lanja	Plan Holiday 1979-80	Lanjia Saora Development Agency, Seranga.	Gumma	Gajapati	1978-79
Saora	6th Five Year Plan 1980-85	Lanjia Saora Development Agency, Puttasing.	Gunupur	Rayagada	1984-85
Bonda	5* Five Year Plan 1974-79	Bonda Development Agency, Mudulipada.	Khairput	Malkangiri	1976-77
Didayi	7* Five Year Plan 1985-90	Didayi Development Agency, Kudumulguma	Kudumulguma & Khairput	Malkangiri	1986-87
Chuktia Bhunila	8 th Five Year Plan 1992-97	Chuktia Bhunjia Development Agency, Sonabeda*.	Komna	Nuapada	1994-95

^{*} Located in Non-TSP areas. The rest 13 Micro Projects are located in 10 ITDA (TSP) areas

Demographic Profile (2007)

Distribution

SI. No.	Name of the PTG	Name of the Micro Project with Address	No. of GPs	No.of Villages/ Hamlets	Geog. area (Sq. Km)	Popu- lation	Density of population per sq km	Average household Size
1	Bonda	Bonda Development Agency, Mudulipada	3	29	130	6008	46	3.8
2	Chuktia Bhunjia	Chuktia Bhunjia Development Agency, Sunabeda	2	14	150	2269	15	4.4
3	Didayi	Didayi Development Agency, Kudumulguma	4	37	250	6545	26	4.0
4	Dongria Kondh	Dongria Kondh Development Agency, Kurli	5	62	115	6036	52	4.2
		Dongria Kondh Development Agency, Parsali	2	40	50.35	2567	51	4.2
5	Juang	Juang Development Agency, Gonasika	6	35	641.44	8281	13	4.8
6 7 8	Hill Kharia, Mankirdia Birhor	Hill Kharia & Mankirdia Development Agency, Jashipur	11	18	129.78	2082	16	3.2
9	Kutia Kondh	Kutia Kondh Development Agency, Belghar	2	68	300	5524	18	4.2
3		Kutia Kondh Development Agency, Lanjigarh	3	16	17.5	2549	146	4.9
10	Lanjia Saora	Lanjia Saora Development Agency, Seranga	3	21	30	5441	181	4.2
		Lanjia Saora Development Agency, Puttasing	1	20	35	5774	165	6.3
11	Lodha	Lodha Development Agency, Morada	6	12	25.23	2840	113	3.2
2	Paudi Bhuyan	Paudi Bhuyan Development Agency, Jamardihi	4	25	188	5633	30	4.5
		Paudi Bhuyan Development Agency, Khuntgaon	5	22	174.77	3914	22	3.9
		Paudi Bhuyan Development Agency, Rugudakudar	8	32	108.79	3655	34	3.8
3	Saora	Saora Development Agency, Chandragiri	10	32	11.59	5361	463	4.8
		Tumba Development Agency, Tumba	3	58	28.49	4040	142	4.1

Source: Socio-Economic Survey conducted by SCSTRTI, BBSR,2001-02 & 2007

Population, Sex Ratio & Households

31.	Name of	Name of the Micro	Pop	ulation (No.)	Sex	Ho	usehold		
10	the PTG	Project with Address	Total	Male	Female	Ratio	PTG	BPL	Landles	
1	Bonda	Bonda Development Agency, Mudulipada	6008	2717	3291	1211	1585	1455	508	
2	Chuktia Bhunjia	Chuktia Bhunjia Development Agency, Sunabeda	2269	1124	1145	1019	519	519	197	
3	Didayi	Didayi Development Agency, Kudumulguma	6545	3064	3481	1136	1633	1633	960	
4	Dongria Kondh	Dongria Kondh Development Agency, Kurli	6036	2553	3483	1364	1430	1258	1260	
		Dongria Kondh Development Agency. Parsali	2567	1069	1498	1401	615	540	416	
5	Juang	Juang Development Agency, Gonasika	8281	4077	4204	1031	1728	1535	316	
6 7 8	Hill Kharia, Mankirdia Birhor	Hill Kharia, Mankirdia Development Agency, Jashipur	2082	1033	1049	1015	659	659	474	
9	Kutia Kondh	Kutia Kondh Development Agency, Belghar	5524	2658	2866	1078	1325	797	299	
	H	Kutia Kondh Development Agency, Lanjigarh	2549	1288	1261	979	591	288	95	
10	Lanjia Saora	Lanjia Saora Development Agency, Seranga	5441	2772	2669	963	1293	633	85	
		Lanjia Saora Development Agency, Puttasing	5774	2825	2949	1044	919	579	97	
11	Lodha	Lodha Development Agency, Morada	2840	1470	1370	932	874	433	211	
12	Paudi Bhuyan	Paudi Bhuyan Development Agency, Jamardihi	5633	2817	2816	1000	1242	1236	111	
	1	Paudi Bhuyan Development Agency, Khuntgaon	3914	1959	1955	998	999	949	925	
		Paudi Bhuyan Development Agency, Rugudakudar	3655	1826	1829	1002	972	962	351	
1	3 Saora	Saora Development Agency, Chandragiri	5361	2679	2682	1001	1128	627	295	
		Tumba Development Agency, Tumba	4040	2003	2037	1017	981	562	248	

Source: Socio-Economic Survey conducted by SCSTRTI, BBSR,2001-02 & 2007

Child Population & Literacy Rate

SI. No	Name of the PTG	Name of the Micro Project with Address	Child Population	Li	teracy Rate	(%)
			(0-6 Yr)	Total	Male	Female
1	Bonda	Bonda Development Agency, Mudulipada	1246	10.33	17 15	4.70
2	Chuktia Bhunjia	Chuktia Bhunjia Development Agency, Sunabeda	747	18.77	28.55	9.17
3	Didayi	Didayi Development Agency, Kudumulguma	1430	7.36	12.34	2.99
4	Dongria Kondh	Dongria Kondh Development Agency, Kurli	1688	16.23	30.27	8.02
		Dongria Kondh Development Agency, Parsali	482	14.40	22.72	6.08
5	Juang	Juang Development Agency, Gonasika	2457	24.12	36,86	11.96
3	Hill Kriana				September 1	
	Mankirdia		10000			
	Birhor	Hill Khana, Mankirda & Birhor Development Agency, Jashipur	308	30.45	41.63	19.45
	Kura Kondh	Kutia Kondh Development Agency, Belchar	2873	25.83	37.96	14.58
		Kutia Kunch Development Agency, Lasiigam	200	32.56	44.64	20.22
0	-Langa Saora	Larger Saora Development Agency, Suranga	2116	29.54	35.23	19.15
		Large Sacra Development Agency, Puttasing	1089	32 99	41.00	25.33
	Logha	Lodne Development Agency, Morada	631	23 41	29.32	17.08
	Paudi Bhuyan	Paud Shayan Development Agency, Jamurdini	1216	34.68	46.25	23.11
		Paud Bhuyan Development Agency Khuntgeon	365	19.23	25 28	12.58
		Paudi Bhuyan Development Agency, Rugudakudan	785	20.41	72.51	13.32
	Sacra	Seora Development Agency: Chandragin	1141	44 00	60.36	29 88
		Turins Development Agency, Turnba	725	26.32	40.86	16.00

Source: Socio-Economic Survey conducted by SCSTRTI, BBSR.2001-02 & 2007

Socio Economic Aspects of PTGs

Occupation, Source of Income, Cultivated Land & Average Size of Landholding

SI. No.	Name of the PTG	Name of the Micro Project with Address	Occupation	Source of Income	Cultivated land(in Acres)	Average size of Landholding per Household (in Acres)
1	Bonda	Bonda Development Agency, Mudulipada	1.2.4	1,2,4,5	1504.44	1.09
2	Chuktia Bhunjia	Chuklia Bhunjia Development Agency, Sunabeda	1,3	1,3,5,9	789.75	1.52
3	Didayi	Didayi Development Agency, Kudumulguma	1,4,6,7,8	1,2,5,9	1653.33	2.60
4	Dongria Kondh	Dongna Kondh Development Agency, Kurli	2,4	1.2,5	362.35	0.29
		Dongna Kondh Development Agency, Parsall	2,4	1.2,5	332.46	2.50
5	Juang	Juang Development Agency, Gonasika	2.4	1.2.5,9	1624.73	1.36
6 7 8	Hil IKharia Mankirdia Birhor	Hill Kharia, Mankindia & Birhor Development Agency, Jashipur	5.9	1,2,5,9	241.22	0.43
9	Kutia Kondh	Kutia Konch Davalopment Agency, Balghar	1.4	1,25	4760 00	1.30
		Kutia Kondh Development Agency, Langgarh	1.3,5	1.2,5.0	1526.41	2.74
10	Lanjia Spora	Lanya Sapra Development Agency, Seranga	1,2,3,5	1.2,5.9	1853 16	1.57
		Lanjie Saora Development Agency, Puttering	1.2.3.5	1.2.3.5	1176.90	1.74
11	Lodha	Lodha Development Agency, Morada	1,5.9	1,2.5.9	694.77	1.34
12	Paudi Bhuyan	Paudi Bhuyan Development Agency, Jamaidhi	1.2.3.4	1,2,3,4,5	2041.60	1.95
		Paudi Bhuyan Development Agency, Khuntgaen	1,4,5	1.2.4.5	1115.32	1.22
		Paud Bluyan Development Agency, Rugudakuda	1,4,5	1.2,4.5	475.06	1.11
13	Saora	Secra Development Agency, Chandragin	1.2,3,5	1,2,3,5	1241.18	1.65
		Tumba Davelopment Agency, Tumba	1,3,4,5	1,2,3,4,5	1138.86	1.59

Source: Socio-Economic Survey conducted by SCSTRTI, BBSR,2001-02 & 2007

Occupation & Source of Income:

Agricultures 1. Horticulture 2, Wage earning 3, Shifting Cultivation 4, Forest Collection 5, Food Gathering 6, Small Business-7, Fishinga8 & Others-9

Life Style & Language

SI. No	Name of the PTG	Life Style (Brief highlights)	Language
1	Bonda	 Autochthones of Bondo hills in Malkangiri district Distinguished appearance of women with shaven heads: wear a short hand-woven bark cloth, ringa and bead necklaces and ornaments covering neck and thorax Men keep long hair and armed with bow, arrow and axe Men known for their aggressiveness Expert hunters, gatherers, shifting cultivators and streambed rice growers Have dual social organization i.e., the moiety system Have girls' dormitory, Selani dingo and boys' dormitory, Ingersing dingo Each village has a community platform, Sindibor Observe Patkhanda Jatra every year. 	Remo-Bonda- a Munda language
2	Chuktia Bhunjia	Inhabitants of Sonabera plateau in Nuapada district Sunader is their supreme deity. Build krichen separately a little away from the main dwelling, for they consider it to be the most sacred seat of their ancestors. Socially divided into two exogamous moieties. Sertied cultivators and dependent on forest produce. Traditional village councils and intervillage councils are functional. Their main festival is Chaitra jutra.	Bhunjia (Oriya+Hindi), Gondi–a Dravidian Language
3	D-dayi	Small hill tribe of Malkangin district Primarily shifting cultivators but depend on forest produce Have guissing, a central place in the village for communal activities Grouped into tive exogramous totemic clans Traditional village council, legar is functional Their two main testivals are Legar pande and Bharo puja.	Gata, a Munda language
4	Dangrus Kandh	Autochthons of the Niyamgri hill ranges in Reyagada district Expert norticulturals and Shifting cultivators Grow pineapples, banana, oranges, turnieric and a variety of cereals and pulses in their swiddens (dongar) Trictional labour cooperatives is operating Organized into strong territorial clan groups Practise clan exogarny and polygyny Girls domittory, Adasbeta is functional Worship earth goddess, Dhamipenu and Kotelwalli and observe the famous meria or kedu testival to appease the deity by sacrificing buffalces.	Kuvi– a Dravidian Language

SI.	Name of the PTG	Life Style (Brief highlights)	Language
5	Juang	Autochtnons of the sacred Gonasika hills in Keonjhar district Primarily shifting cultivators but decend on forest collections Live in uniclan villages and practise village exceamy Traditionally organized into strong corporate groups - Barabhai, at the village level headed by Ardhan and Desha at the picha (temtonal confederation of villages) level headed by Sardar Youth domitory-cum-community centre is called Manda ghar / Majang Their important festival is Pus Puni	Juang-a Munda language
6	HillKharia,	A primitive section of the Kharia tribe inhabiting the Similipal hills Live in small forest settlements Subsist on hunting and gathering Expert in collection of honey, arrownoot and resin.	Kharia + Munda- Munda languages
78	Mankirdia / Birhot	A typical semi-nomadic hunting and food galbering tribe and a primitive section of Birhor tribe wandering in and around Similipal hills Expert in catching monkeys and making ropes out of the bark of sialir jute fibre Wander inside forest in small bands. Tanda Live in temporary cone shaped leaf huls. Kumbha Have girls dormitory. Kudi-ada Shuttle between market and forest Observe Hera or Challa parda	
9	Kulia Kondh	Inhabitants of Belghar Landgam highland of Prefibers and Katahardi debicts Have linear housing pattern in the Disvision style Boys' and girls' dormitories are functional Principally shifting cultiwaters but depend upon forest produce Maintly grow furmers and a variety of cereals and pulses in their saviddens Organize transselves into strong dain groups Sapuranda is regarded by them as their place of origin and therefore the math sacred ceribe Observe Andu festival by sacrificing buffaloes	Kui- a Dravidien Language
1071	Longa Sacro ASacra	Inhabitants of the highlands of Rayageda, Gajapan and Garaian districts Have scattered housing pattern. The village guerdian defines are represented by wooden posts installed at the entrance of the village Pursue shifting cultivation and prepare tenaced fields for rice outsvation Have their traditional labour cooperatives, water Absence of clan and presence of lineage organization called Strings Famous for their attractive wall printings, these or with Observe Gast, the secondary burist itself to commonizate the dead by secreting buffalors and erecting merhirs.	Sora-a Munda language


SI. No	Name of the PTG			
		Inhabitants of Suliapada and Moroda Blocks in Mayurbhani district Earn livelihood from rice cultivation, raising silk cocoons, selling firewood	Lodha- an Indo- Aryan Language	
13	Paudi Bhuyan	A hill dwelling primitive section of the Bhuyan tribe Inhabit the Bhuyan Pirhas of Keonjhar, Sundargarh and Dhenkanal districts Shifting cultivators but depend on forest produce Have youth dormitory and community centre, Darbar, in the village The corporate body of traditional village council still effective Known for their special Changu dance.	Oriya- an Indo- Aryan Language	

Settlement Pattern & Housing

Si.No Name of the PTG & Settlement Pattern & Housing

1 Bonda

Scattered Housing



2 Chuktia Bhunjia

> Linear housing pattern in Dravidian Style



Didiyi

Scattered Housing



4 Dongria

Linear Housing Pattern




5 Juang

Scattered Housing



6 Hill Kharia

Scattered housing pattern



7 Mankirdia / 8 Birhor

> Circular arrangement of cone shaped Leaf huts (kumbha)



9 Kutia Kondh

Linear housing pattern



10 Lanjia 11 Saora & Saora

> Scattered Housing



Lodha 12 Almost linear pattern Paudi 13 Bhuyan Scattered Housing

17

TRADITIONAL SKILLS OF SELECTED PTGs

1. HILL KHARIA

- Collection and semiprocessing of honey, resin, arrowroot
- Broom stick making
- Mat making
- Khali stitching and pressing

4.PAUDI BHUYAN

- Broomstick making
- Mat making
- Basketry
- Litchi cultivation
- Tussar rearing
- Changu Dance







2. MANKIRDIA/ 3. BIRHOR

- Basket and Rope making out of siali fiber, sabal grass and jute
- Khali stitching and pressing
- Monkey catching



5. JUANG

- · Wood carving
- · Comb making
- Shifting cultivation
- Changu Dance



10

6. BONDA

- Weaving of Clothes and Carpet
- Bead Necklaces making
- . Broomstick making
- Vegetable cultivation
- Archery



7. DIDAYI

- Bamboo basketry
- . Weaving
- Broomstick making
- Archery



8. LANJIA SAORA 9. SAORA

- · Icon (wall painting)
- · Wood carving
- Stone Terracing & Water management in cultivable land
- Cashew plantation and processing



10. KUTIA KONDH

- Broomstick making
- Khali stitching and pressing
- Shifting cultivation
- Cultivation of turmeric, mustard, etc





11. LODHA

Sabal rope making



12. CHUKTIA BHUNJIA

- Bamboo basketry
- Settled cultivation



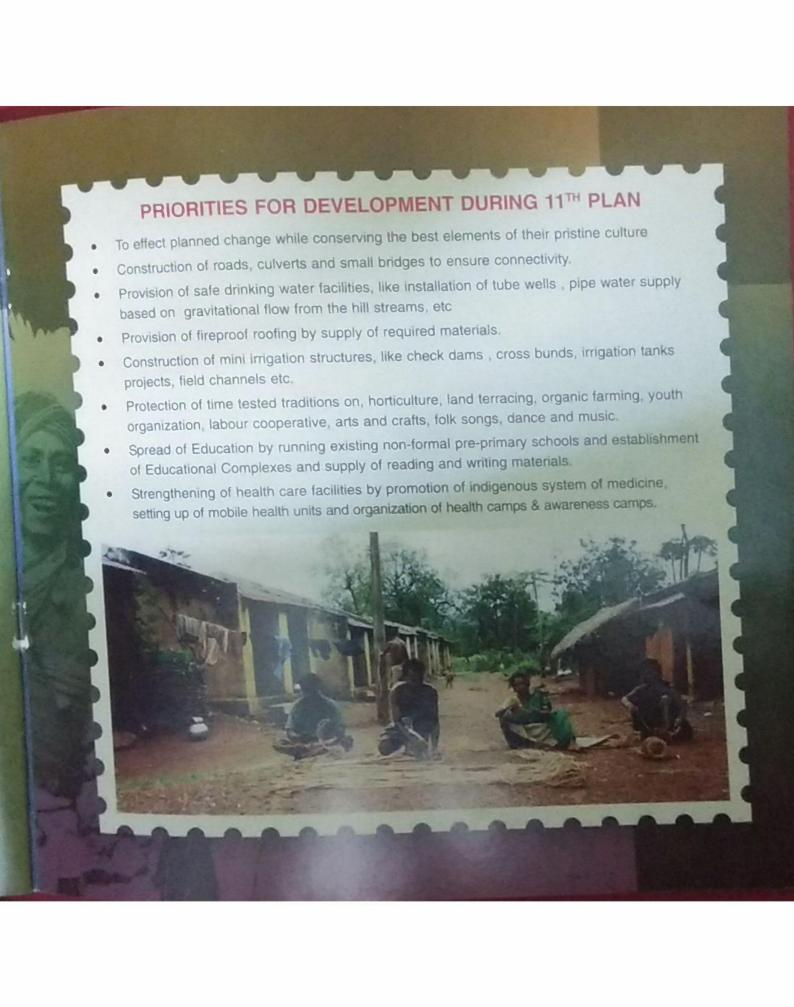
13. DONGRIA KONDH

- Embroidery
- Wood carving and decorating
- · Well painting
- · Comb making
- Pineapp
 le cultivation
 and
 fruit processing



MAJOR PROBLEMS

SI. No.	Name of the PTG	Name of the Micro Project with Address	Specific Problems	
1	Bonda	Bonda Development Agency, Mudulipada	Endemic Malaria and Malnutrition Aggressive tendencies and litigations	Inadequate health care facilities
2	Didayi	Didayi Development Agency, Kudumulguma	Endemic Malaria , T.B. Yaws, Skin diseases, water borne diseases	Unhygienic living conditions
3	Kutia	Kutia Kondh Development Agency, Belghar	and Malnutrition Shortage of plain land for settled	Very low rate of
	Kondh	Kutia Kondh Development Agency, Lanjigarh	cultivation Lack of vocational education	literacy and lack of
4	Dongria Kondh	Dongria Kondh Development Agency, Kurli	Endemic Malaria and Malnutrition Shortage of plain land for settled	awareness
		Dongria Kondh Development Agency, Parsali	cultivation Lack of vocational education	Undulated land & shifting cultivation
5	Lanjia	Lanjia Saora Development Agency, Seranga	Endemic Malaria T.B, Yaws, Skin diseases, water borne diseases and Malnutrition Shortage of plain land for settled	 Inadequate impation
	Saora	Lanjia Saora Development Agency, Puttasing		facilities.
6	Saora	Saora Development Agency, Chandragiri	Under-employment & seasonal out migration	Deforestation, Soil erosion
		Tumba Development Agency,Tumba	Transformation of cultural traditions Elephant Menace	Payment of high bride
7	Juang	Juang Development Agency, Gonasika	Endemic Malaria, Skin diseases.	price, heavy drinking habits
8	Paudi	Paudi Bhuyan Development Agency, Jamardihi	water borne diseases and Mainutation	Indebtedness and
	Bhuyan	Paudi Bhuyan Development Agency, Khuntgaon	Elephant Menace & Threat to life	exploitation by money lender
		Paudi Bhuyan Development Agency, Rugudakudar	and property	middlemen and dishonest traders
9 10	- HillKharia, Mankirdia	HillKharia, Mankirdia / Birhor Development Agency, Jashipur	Hunting and food gathering subsistence	Lack of Ventilation in
11	Birnor	Chuktia Bhunjia Development Agency, Sunabeda	Semi normadic way of life Non possession of cultivable land	Thatched house
12	Chuktia Bhunjia	Lodha Development Agency, Morada	Endemic Malaria , T.B. Skin diseases, water borne diseases	 Inaccessibility of the liebital
13	Locha		and Malnutrition	





Scheduled Castes and Scheduled Tribes Research and Training Institute (SCSTRTI), CRPF Square, Bhubaneswar - 751003

Web Site-scstrti.in, E mail - scstrti@yahoo.co.in, Telephone -0674 - 2563649 / 2561635

Acknowledgements
Photography - Shri Pinaki Sen
Trahi Achyuta Cine Arts, Bhubaneswar
Designing & Printing - CBSC, Bhubaneswar

ISBN - 81 - 902819 - 5 - X