



ITDA Profile

Edited by

Prof. (Dr.) A.B. Ota, I.A.S Sri B.N. Mohanty

Compiled by Statistical Cell, SCSTRTI

Scheduled Castes and Scheduled Tribes Research and Training Institute

(SCSTRTI), CRPF Square, Bhubaneswar-751003

2009



Foreword Preface

Nilagiri	1
Baripada	3
Karanjia	5
Rairangapur	7
Kaptipada	9
Parlakhemundi	11
Phulbani	13
Baliguda	15
Thuamul Rampur	17
Koraput	19
Jeypore	21
Malkangiri	23
Nabarangpur	25
Rayagada	27
Gunupur	29
Keonjhar	31
Champua	33
Kuchinda	35
Sundargarh	37
Bonai	39
Panposh	41

REFERENCE

- "Prospective Plan of Action for Sustainable Development of ITDA during 11th Plan Period (2007-08 to 2011-12)" for Nilagiri, Baripada, Karanjia, Rairangapur, Kaptipada, Parlakhemundi, Phulbani, Baliguda, Thuamul Rampur, Koraput, Jeypore, Malkangiri, Nabarangpur, Rayagada, Gunupur, Keonjhar, Champua, Kuchinda, Sundargarh, Bonai, Panpos ITDAs. (unpublished report)
- 2. District Statistical Hand Book 2005 for 30 districts of Orissa Directorate of Economics & Statistics Orissa, Bhubaneswar.
- 3. Census of India 1991 and 2001.

Foreword

The State of Orissa has the unique distinction of having as many as 62 different tribal communities. They account for 22.13% of the State's population. The Tribal communities of the State occupies about 45% of the State's geographical landscape - specified as "Scheduled Area".

Development intervention along with protective discrimination is the main objective of state's policy for the upliftment of tribal communities. For smooth administration of the tribal areas and timely implementation of plans and programmes in 118 blocks having 50% or more ST population, 21 ITDAs were created in the State. These ITDAs implement a number of income generating schemes and infrastructure development projects under various plans and programmes formed by the State and Central Government.

For better planning and monitoring of the programmes implemented by ITDAs, a database is required. In this backdrop, this book is a humble attempt by Orissa SC & ST Research and Training Institute to depict important information about all the 21 ITDAs of the State.

To compile information on the demographic and socio-economic aspects of these 21 ITDAs in one volume, SCSTRTI has prepared this colourful document. Prof. (Dr.) A.B. Ota, I.A.S. (Director), Sri B.N. Mohanty (Statistician) and his staff Sri B.C. Sahoo (Statistical Assistant), Sri D.G. Mallik (Statistical Assistant) and Sri Sridhar Panda (Statistical Assistant) have put all out efforts to bring out this booklet. I hope learned readers, researchers and planners will find this book useful.

Shri A.K. Tripathy, I.A.S.

Triped

Principal Secretary to Government ST & SC Development Department Government of Orissa

Preface

The Fifth Five Year Plan provided for a policy shift in relation to development of Tribal Communities and Scheduled Areas. In addition to introducing the concept of Tribal Sub Plan (TSP) under which different Departments of Central as well as State Government were required to set apart plan outlays for economic development of Scheduled Tribes in proportion to their population, ITDAs were created to plan and monitor implementation of the TSP in the Blocks having majority of tribal population. Accordingly, 21 ITDAs were created in Orissa for 118 Blocks forming part of the State's Scheduled Area.

ITDAs are also assigned tasks to directly implement income generating schemes and infrastructure development projects for which allocations were made under State and Central Plans. Indeed, the major portion of Special Central Assistance (SCA) to Tribal Sub Plan (TSP) was released to the ITDAs for implementing family oriented income generating schemes for tribal families below the poverty line and incidental infrastructure. With the passage of time, a major portion of allocations received from the Central Government as assistance under Article 275 (1) of the Constitution started flowing to the ITDAs for implementing various infrastructure development projects to improve the backward forward linkages, welfare schemes meant for tribal communities and to raise the level of administration in the remote tribal villages of the Scheduled Area.

In addition to SCA and allocation under Article 275 (1) of the Constitution, ITDAs receive funds out of State Plan, Non-Plan, Centrally Sponsored Schemes etc. ITDAs of KBK districts also receive funds under the Revised Long Term Action Plan (RLTAP) for implementing some of the activities.

There is no single document available incorporating basic information about all the 21 ITDAs. Often researchers, planners and administrators look for such information for various purposes, but they find it extremely difficult to access. Realizing this deficiency of a reliable data base, SCs & STs Research and Training Institute has made a modest attempt to gather basic information of all the 21 ITDAs and have compiled them in a consolidated form. It is hoped that this publication will be helpful to the Planners, Researchers, Academicians, Development Administrators, Social Scientists and the General Public as a whole.

This publication i.e. "ITDA Profile" has been compiled by the Statistical Cell of this Institute from different secondary sources. It contains demographic, socio-economic and infrastructure data of each ITDA of the state.

I am thankful to the members of the Statistical Cell of this Institute headed by Sri B.N.Mohanty, Statistician including Sri B.C.Sahoo (S.A.), Sri D.G.Mallik (S.A.) and Sri Sridhar Panda (S.A.) for their efforts in compilation of this book.

The state of the s

Prof. (Dr.) A.B.Ota, IAS Director, SCSTRTI

ITDA, NILAGIRI

Geographical Area 252.91 Sq. Km.

Location Latitude -21°55'-21°79'N

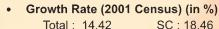
Longitude-86°60'-86°88'E

Forest Area 956 hect.

Density of Population 447 per Sq. Km.

No. of Blocks 01 No. of GPs 44 No. of Inhabited Village 137 No. of Uninhabited Village 12 No. of Household 18319 6 **Average Household Size** Population (2001 Census)

> Total: 1,10,232 (Male - 55,975 & Female - 54,257) SC : 10,418 (Male - 5,270 & Female - 5,148) ST : 61,356 (Male - 30,834 & Female - 30,522)



Literacy Rate (1991 Census) (in %)

Total: 43.89 SC: 39.47 ST: 22.46 Female Literacy Rate (1991 Census) (in %) Total: 30.46 SC: 23.21 ST: 9.55

Sex Ratio (2001 Census)

Total: 969 SC: 977 ST: 990

Major Tribal Communities : Bhatudhi, Bhumij/Bhumija, Kol, Santal,

Mankirdia

Major Crops Paddy, Wheat, Greengram, Ground Nut,

Sunflower, Black Gram

ST: 21.58

Soil Types : Loose & loamy with tings of red & black

(Plain Area), Haematitic & Keolinic with

little humus content.

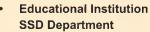
Mining & Quarry : Granite, Slate Stone, Copper, Nickel, Iron

& Flient Stone









High School 02 Kanyashram 02 : 02 Ashram School Sevashram : 06 Residential Sevashram School & Mass Education Dept. High School 30 M. E. 37 Primary School : 91 College : 04 No. of Financial Institutions (Banks) : 08 No. of Cooperative organisation : 02 Lamps cooperative societies : 12





Weekly Market (Hats)

No. of Medical Institution

: 15

Allopathic	:	01
MHC	:	05
ANM CENTRE	:	30
Leporasy Centre	:	05
Homeopathic	:	03
Ayurvedic	:	02
No. of Veterinary Animal Husbandry Centre	•	
Veterinary & Dispensary	:	02
Livestock Aid Centre	:	07
Artificial Insemination Centre	:	06
No. of Post Offices		
Sub Office	:	02
Branch Office	:	22
Drinking water facilities		
Tuhe well		226

ITDA, BARIPADA

Geographical Area 2724.25 Sq. Km.

Location Latitude - 21°35'-22°15' N

Longitude - 86°40'-87°15'E

Forest Area 226.64 Hect. **Density of Population** 343 per Sq. Km.

No. of Blocks 10 No. of GPs 177 No. of Inhabited Village 1764 No. of Uninhabited Village 126 No. of Household 198256 Average Household Size 5

Population (2001 Census) : Total: 9,30,367 (Male - 4,72,521 & Female - 4,57,846) SC: 62,530 (Male - 31,581 & Female - 30,949) ST : 4,97,677 (Male - 2,52,235 & Female - 2,45,442)

Growth Rate (2001 Census) (in %)

Total: 15.11 SC: 6, 33 ST: 16.96

Literacy Rate (1991 Census) (in %)

SC: 29.55 ST: 20.24 Total: 57.66 Female Literacy Rate (1991 Census) (in %)

Total: 37.33 SC: 15.51 ST: 9.31

Sex Ratio 2001 Census

SC: 980 ST: 973 Total: 969

Major Tribal Communities: Bhatudhi, Bhumij/ Bhumija, Kol,

Santal, Mankirdia, Khadia, Munda,

Lodha, Mahali

Major Crops : Paddy, Maize, Arhar, Vegetable, Oilseed, Ground Nut, Sunflower, Blackgram

Soil Types : Loose & loamy with tings of red & black

(Plain Area), Haematitic & Keolinic with little humus content.

Mining & Quarry : Granite, Slate Stone, Copper, Nickel, Iron & Flient Stone











High School : 04
Kanyashram : 01
Ashram School : 04
Sevashram : 31
Residential Sevashram : 02

School & Mass Education Dept.

High School : 196
M. E. : 322
Primary School : 1155
College : 027
No. of Financial Institution (Bank) : 54

No. of Co-operative organisation

LAMPS : 20
• Weekly Market (Hats) : 135





. No. of Medical Institution

Allopathic : 51
Homoeopathic : 10
Ayurvedic : 12

. No. of Veterinary and Animal Husbandry

Veterinary Dispensary : 19
Livestock Aid Centre : 77

No. of Post office : 178

· Drinking water facilities

 Pipe Water
 : 08

 Well
 : 3207

 Tube Well
 : 2634

 Pond
 : 36

ITDA, KARANJIA

Geographical Area 3077 Sq. Km.

Location Latitude -21°17'-22°03'N

Longitude-85°40'-87°10'E

Forest Area 20195 Hects.

Density of Population 237 per Sq. Km.

No. of Blocks 05 70 No. of GPs No. of Inhabited Village 767 No. of Uninhabited Village 05 No. of Household 78475

5 Average Household Size

Population (2001 Census) :

Total: 3,71,630 (Male -1,85,557 & Female -1,86,073) : 44,814 (Male - 22,367 & Female - 22,447) : 2,24,918 (Male -1,11,887 & Female -1,13,031)

Growth Rate (2001 Census) (in %)

SC: 114.72 Total: 18.88 ST: 10.15

Literacy Rate (1991 Census) (in %)

Total: 34.60 SC: 44.49 ST: 23.76

Female Literacy Rate (1991 Census) (in %) Total: 31.89 SC: 26.31 ST: 11.44

Sex Ratio (2001 Census) (in %)

Total: 1003 SC: 1004 ST: 1010

Major Tribal Communities Bhuiyan, Bhumij, Gond, Kol,

Munda, Santal, Sounti, Bathudi, Hill Kharia & Mankidia

Major Crops Paddy, Oil seeds, Maize, Arhar, Sabai & Vegetables

Soil Types Red soil with laterite origin and rocky and black cotton soil.

Mining & Quarry Granite, Slate Stone, Copper,

Nickel, Iron & Flient Stone









• Educational Institution SSD Department

Co-op. society

Weekly Market (Hats)

Lamp

High School	:	04
Kanyashram	:	01
Ashram School	:	-
Sevashram	:	23
Residential Sevashram	:	05
School & Mass Education Dept.		
High School	:	880
M. E.	:	134
Primary School	:	449
College	:	012
No. of Financial Institution (Bank)	:	20
No. of Co-operative Origanisation		

: 08

: 08

: 26



No. of Medical Institution

Allopathic	:	18
ANM	:	74
Homoeopahty	:	05
Ayurvedic	:	05
No. of Veterinary & Animal Husbandry Centre)	
Veterinary Dispensary		05

Veterinary Dispensary : 05
L.I. Centre : 05
No. of Post Office : 57

Drinking Water Facilities

 Well
 : 678

 Tube Well
 : 2302

 Pond
 : 466

 Pipe Water
 : 39

ITDA, RAIRANGAPUR

Geographical Area 1748 Sq. Kms.

Location Latitude-20°-20°40'N

Longitude-85°54'-85°27'E

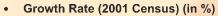
Forest Area 14241 Hects.

Density of Population 254 per Sq. Kms.

No. of Blocks 07 No. of GPs 71 757 No. of Inhabited Village No. of Uninhabited Village 50 No. of Household 94961 Average Household Size

Population (2001 Census)

Total: 4,43,341 (Male - 2,20,040 & Female -2,23,301) SC : 26,400 (Male - 13,087 & Female - 13,313) ST : 2,92,030 (Male -1,43,897 & Female -1,48,133



Total: 13.57 SC: 9.43 ST: 11.86

Literacy Rate (1991 Census) (in %)

ST: 24.89 Total: 34.28 SC: 28.57

Female Literacy Rate (1991 Census) (in %)

Total: 17.68 ST: 10.44 SC: 21.00

Sex Ratio (2001 Census)

Total: 1015 SC: 1017 ST: 1029

Santal, Kol, Bhumij, Khaira, Munda, Major Tribal Communities Ho, Mundari & Bhuyan

Major Crops Paddy, Pulses, Fibre crops,

Sugarcane, Cotton, Tabacco &

Vegetables

Soil Types China clay, Asbestos, Galena,

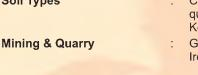
quartzite, Soap stone Haematitic & Keolinic with little humus content.

Granite, Slate Stone, Copper, Nickel,

Iron & Flient Stone











Educational Institution SSD Department

High School Kanyashram 01 Ashram School 04 Sevashram Residential Sevashram 20 School & Mass Education Dept. High School 015 M. E. 138 Primary School 599 College 011

No. of Financial Institution (Bank)

No. of Co-op. Organisation

Technical Institute

LAMP : 12 Co-operative Store : 02

001

NA

51

Weekly Market (Hats)



No. of Medical Institution

Allopathic : 23
Homoeopathy : 04
Ayurvedic : 02
ANM : 117

No. of Veterinary & Animal Husbandry

Veterinary Dispensary : 10
Live Stock Centre : 29
No. of Post Office : 105

• Drinking Water facilities

Well : 1147
Tube Well : 1730

ITDA, KAPTIPADA

GeogrAaphical Area : 10418 Sq. Kms.

Location : Latitude-20°20'-21°56'N

Longitude-86°18'-81°51'E

Forest Area : 15146 Hects.

• **Density of Population** : 274 per Sq. Kms.

No. of Blocks : 04
No. of GPs : 64
No. of Inhabited Village : 488
No. of Uninhabited Village : 07
No. of Household : 69848
Average Household Size : 5
Population (2001 Census) :

Total : 3,28,065 (Male -1,65,893 & Female -1,62,172) SC : 20,966 (Male-10,549 & Female-10,417) ST : 2,18,675 (Male-1,10,020 & Female-1,08,655)



Growth Rate(2001 Census) (in %)

Total: 18.75 SC: 21.69 ST: 24.21

Literacy Rate (1991 Census) (in %)

Total: 34.21 SC: 35.83 ST: 24.00

Female Literacy Rate (1991 Census) (in %)

Total: 21.20 SC: 20.73 ST: 8.70

Sex Ratio (2001 Census)

Total: 978 SC: 987 ST: 993

Major Tribal Communities Santal, Bathudi, Bhumij & Kolha

Major Crops : Moong, Blackgram, Horsegram,

Paddy, Mustrad, Arhar, Sabai

grass.

Soil Types : Alluvial soil, Red soil and laterite

soil.

Mining & Quarry Granite, Dolerite, Laterite





Educational Institution SSD Department

 High School
 : 02

 Kanyashram
 : 02

 Ashram School
 : 02

 Sevashram
 : 15

 Residential Sevashram
 : 01

 School & Mass Education Dept.

 High School
 : 067

M. E. : 107
Primary School : 413
College : 012
No. of Financial Institution (Banks) : 21
No. of Co-op. : 12

: 53

Weekly Market (Hats)

No. of Medical Institution

Allopathic : 21
ANM : 73
Homoeopathy : 06
Ayurvedic : 07

No. of Veterinary & Animal Husbandry
Veterinary Dispensary : 07

Veterinary Dispensary : 07
L.I. Centre : 24
Artificial Insemination Centre : 14
No. of Post Office : 110

Drinking Water Facilities

Well : 721
Tube Well : 2391
Pipe Water : 04

ITDA, PARLAKHEMUNDI

• Geographical Area : 3574.40 Sq. Kms.

Location : Latitude-18°52'-19°38'N
Longitude-83°55'-84°25'E

Forest Area : 67247 Hects.

• Density of Population : 971 per Sq. Kms.

No. of Blocks : 05
No. of GPs : 96
No. of Inhabited Village : 1305
No. of Uninhabited Village : 75
No. of Household : 72666
Average Household Size : 5
Population (2001 Census)

Total : 3,47,022 (Male -1,70,142 & Female -1,76,880)
SC : 11,561 (Male - 5,708 & Female - 5,853)
ST : 2,37,489 (Male -1,15,715 & Female - 1,21,774)



Growth Rate (2001 Census) (in %)

Total: 20.65 SC: 7.70 ST: 21.60

Literacy Rate (1991 Census) (in %)

Total: 24.72 SC: 24.79 ST: 16.60

Female Literacy Rate (1991 Census) (in %)

Total: 12.81 SC: 10.91 ST: 6.91

Sex Ratio (2001 Census)

Total: 1039 SC: 1025 ST: 1053

Major Tribal Communities : Saora, Kondh, Sabara

Major Crops : Paddy, Ragi, Maize,

Blackgram, Horsegram

Soil Types : Clay loam, Sandy loam and

Red soil

Mining & Quarry : NA





Educational Institution SSD Department

High School : 07
Kanyashram : Ashram School : 02
Sevashram : 31
Residential Sevashram : 01
School & Mass Education Dept.
High School : 036

M. E. : 211
Primary School : 552
College : 007

No. of Financial Institution (Banks) : 23

No. of Co-operative Organisation

LAMP : 07 T.D.C.C. : 08

Weekly Market (Hats) : 28



No. of Medical Institution

Allopathic : 21
A.N.M. Centre : 102
Homoepathy : 01
Ayurvedic : 03

No. of Veterinary and Animal Husbandry

Veterinary Dispensary : 07
L.I. Centre : 26
No. of Post Office : 85

• Drinking Water Facilitiies

Well : 1425
Tube Well : 1981
Pipe Water : 32

ITDA, PHULBANI

Geographical Area: 2017.61 Sq. Kms.

Location : Latitude-20°25'-20°70'N

Longitude-83°75'-84°50'E

Forest Area : 30,466 Hect.

Density of Population : 117 per Sq. Kms.

No. of Blocks
No. of GPs
No. of Inhabited Village
No. of Uninhabited Village
32
No. of Household
35092
Average Household Size

Population (2001 Census) :

Total : 1,53,830 (Male - 76,959 & Female - 76,871) SC : 33,638 (Male - 16,753 & Female -16,885) ST : 85,327 (Male - 42,578 & Female - 42,749)



Growth Rate (2001 Census) (in %)

Total: 14.42 SC: 18.46 ST: 21.58

• Literacy Rate (1991 Census) (in %)

Total: 39.02 SC: 44.32 ST: 34.22

• Female Literacy Rate (1991 Census) (in %)

Total: 31.56 SC: 12.23 ST: 8.59

Sex Ratio (2001 Census)

Total: 999 SC: 992 ST: 1013

• Major Tribal Communities : Kandh

Major Crops : Paddy, Maize, Ragi,

Arhar, Tormeric & Ginger

Soil Types : Red Sands loam with less

water holding capacity and

black alluvial

Mining & Quarry : N.A.





• Educational Institution SSD Department

oob bepartment		
High School	:	04
Kanyashram	:	02
Ashram School	:	02
Sevashram	:	17
Residential Sevashram	:	00
School & Mass Education Dept.		
High School	:	024
M. E.	:	055
Primary School	:	326
College	:	002
No. of Financial Institution (Bank)	:	80
No. of Co-operative Organisation		
LAMP	:	06
Agriculture Credit Co-operative	:	06
Non Agri. Credit Co-operative	:	02
Weekly Market (Hats)	:	16



No. of Medical Institution

	Allopathic	:	14
	A.N.M. Centre	:	43
	Homoeopathic	:	02
	Ayurvedic	:	01
•	No. of Veterinary and Animal Husbandry		
	Veterinary Dispensary	:	04
	L.I. Centre	:	25
•	No. of Post Office	:	71
•	Drinking water facilities		

 Well
 : 1074

 Tube Well
 : 1309

 Pond
 : 244

 Pipe Water
 : 03

ITDA, BALIGUDA

Geographical Area : 3061 Sq. Kms.
 Location : Latitude - 19°30'N

Longitude - 84° 39'E

Forest Area : 1,10,480 Hect.

Density of Population : 147 per sq kms.

No. of Blocks
No. of GPs
No. of Inhabited Village
No. of Uninhabited Village
No. of Household
Average Household Size
4

Population (2001 Census) :

Total : 4,50,277 (Male - 2,22,970 & Female -2,27,307)

SC : 66,724 (Male - 33,090 & Female -33,634)

ST : 2,45,150 (Male - 1,21,604 & Female - 1,24,699)



Growth Rate (2001 Census) (in %)

Total: 19.26 SC: 17.14 ST: 20.14

Literacy Rate (1991 Census) (in %)

Total: 42.78 SC: 15.96 ST: 41.27

Female Literacy Rate (1991 Census) (in %)

Total: 26.00 SC: 15.99 ST: 12.27

Sex Ratio (2001 Census)

Total: 1019 SC: 1016 ST: 1025

Major Tribal Communities : Kandha (Kutia Kondha)

Major Crops : Paddy, Ragi, Turmeric, Ginger, Till,
Bin, Mustrad, Ground Nut, Potato

Soil Types : Moderately Fertile

Mining & Quarry : Manganize, Graphaite, Buxite, Iron

ore, Pyoxine, Granite, Charnockite





Educational Institution

SSD Department

 High School
 : 12

 Kanyashram
 : 01

 Ashram School
 : 04

 Sevashram
 : 75

 Residential Sevashram
 : 02

School & Mass Education Dept.

High School : 061
M. E. : 257
Primary School : 743
College : No. of Financial Institution (Bank) : 34

No. of Co-operative organisation

Lamp : 25 Weekly Market (Hats) : 43



No. of Medical Institution

Allopathic : 155
Homoeopathy : 13
Ayurvedic : 14

. No. of Veterinary & Animal Husbandry

Veterinary Dispensary : 15
Livestock Centre : 50

No. of Post Offices : 193

Drinking Water Facilities

 Tube Well
 : 4213

 Well
 : 435

 Pipe Water
 : 07

ITDA, THUAMUL RAMPUR

• Geographical Area : 742.59 Sq. Kms.

Location : Latitude-19°3' - 21°5'N

Longitude-82°20' - 83°47'E

Forest Area
 Density of Population
 42061 Hects.
 190 per Sq. Kms.

No. of Blocks : 02
No. of GPs : 37
No. of Inhabited Village : 697
No. of Uninhabited Village : 81
No. of Household : 33912
Average Household Size : 4
Population (2001 Census)

Total : 1,40,912 (Male - 69,560 & Female - 71,352) SC : 34,969 (Male - 17,329 & Female - 17,640) ST : 71,352 (Male - 36,537& Female - 38,006)



Growth Rate (2001 Census) (in %)

Total: 20.69 SC: 23.31 ST: 22.45

Literacy Rate (1991 Census) (in %)

Total: 14.43 SC: 17.50 ST: 9.70

Female Literacy Rate (1991 Census) (in %)

Total: 5.19 SC: 5.71 ST: 1.92

Sex Ratio (2001 Census)

Total: 1026 SC: 1018 ST: 1040

Major Tribal Communities : Kondha, Paraja, Gond,

Kondadora, Saora

Major Crops : Paddy, Ragi, Til, Mustrad, Lin seed,

Castere, Oil seeds, Maize, Arhar, Sabai, Groundnut, Green gram, Black

gram, Horse gram, Cow pea,

Garlic, Ginger, Turmeric & Vegetables

Soil Types : Loose & loamy with tings of red &

black (Plain Area), Haematitic & Keolinic with little humus content.

Mining & Quarry : Graphite, Manganese, Buxite,

Lithomargic clay, Cobalt & Galore







High School Kanyashram 02 Ashram School Sevashram Residential Sevashram 01 School & Mass Education Dept. High School 20 M. E. 32 Primary School 162 01 College

No. of Financial Institution (Bank) No. of Co-operative Organisation LAMP 06 Co-operative society 06 Weekly Market (Hats) N.A.

10

No. of Medical Institution

Allopathic : 10 Homoeopathy : 03 Ayurvedic : 04

No. of Veterinary & Animal Husbandry Centre

Veterinary Dispensary : 03 L.I. Centre : 17 No. of Post Offices : 34

Drinking Water facilities

Tube Well : 1504 Well : 176 Pipe Water : N.A.

ITDA, KORAPUT

• Geographical Area : 3710.18 Sq. Kms.

Location : Latitude-17°50' - 20°30'N

Longitude-81°27' - 84°10'E

Forest Area : 17,525 Hects.
 Density of Population : 147 per Sq. Kms.

No. of Blocks : 09
No. of GPs : 130
No. of Inhabited Village : 1231
No. of Uninhabited Village : 55
No. of Household : 131291
Average Household Size : 4

Population (2001 Census)

Total : 5,32,552 (Male - 2,64,869 & Female - 2,67,683) SC : 57,374 (Male - 28,394 & Female - 28,980) ST : 3,16,197 (Male - 1,56,341 & Female - 1,59,856)



Growth Rate (2001 Census) (in %)

Total: 14.34 SC: 10.98 ST: 13.85

Literacy Rate(1991 Census) (in %)

Total: 24.64 SC: 19.24 ST: 6.63

Female Literacy Rate (1991 Census)

Total: 15.15 SC: 7.24 ST: 1.64

Sex Ratio (2001 Census) (in %)

Total: 1010 SC: 1020 ST: 1022

Major Tribal Communities : Kondha, Paroja, Parenga

Major Crops : Paddy, Ragi, Til, Mustrad, Oil seeds &

Vegetables

Soil Types : Finesilt alluvial and Red lateritic soil

Mining & Quarry : Buxite, Lime Stone, Mica and Quartzite



Educational Institution SSD Department

High School: 04Kanyashram: 07Ashram School: 04Sevashram: 56Residential Sevashram: 07

School & Mass Education Dept.

High School : 51
M. E. : 102
Primary School : 968
College : 01
No. of Financial Institutions (Bank) : 40

No. of Co-operative Organisation

LAMP : 14
Weekly Market (Hats) : 41





No. of Medical Institution

Allopathic : 32
Homoeopathy : 04
Ayurvedic : 05
A.N.M. Centre : 129

• No. of Veterinary & Animal Husbandry Centre

Veterinary Dispensary : 14
L.I. Centre : 13
No. of Post Offices : 122

Drinking Water Facilities

 Tube Well
 : 3456

 Well
 : 602

 Pipe Water
 : 09

ITDA, JEYPORE

• Geographical Area : 2925.46 Sq. Kms.

Location : Latitude -18° 35' -19° 13' N

Longitude - 82°10' - 82°40' E

Forest Area : 34754 Hect.

Density of Population : 157 per Sq. Kms.

No. of Blocks
No. of GPs
No. of Inhabited Village
No. of Uninhabited Village
28
No. of Household
111109

Average Household Size
 Population (2001 Census)

Total : 4,58,111 (Male - 2,28,713 & Female - 2,29,398) SC : 70,572 (Male - 35,368 & Female - 35,204) ST : 2,39,359 (Male -1,18,960 & Female - 1,20,399)



Growth Rate (2001 Census) (in %)

Total: 15.03 SC: 12.48 ST: 10.43

Literacy Rate (1991 Census) (in %)

Total: 16.82 SC: 12.13 ST: 8.46

Female Literacy Rate (1991 Census)

Total: 7.85 SC: 3.74 ST: 1.49

Sex Ratio (2001 Census) (in %)

Total: 1003 SC: 995 ST: 1012

Major Tribal Communities : Paraja, Bhumija, Kondh, Gadaba,

Pentia, Bhottada, Dhorua, Omanatya,

Saora

Major Crops : Paddy, Maize, Ragi, Niger, Sugarcane,

Black gram & Arhar

Soil Types : Fine silt alluvial and red lateritic soil

Mining & Quarry : NA





Educational Institution

SSD Department

High School	:	07
Kanyashram	:	06
Ashram School	:	05
Sevashram	:	39
Residential Sevashram	:	07
School & Mass Education Dept.		
High School	:	032
M. E.	:	205
Primary School	:	465
College	:	004
No. of Financial Institution (Bank	() :	26

: 07

39

No. of Co-operative Organisation

Weekly Market (Hats)



Pipewater

•	No. of Medical Institution		
	Allopathic	:	30
	Homoeopathic	:	05
	Ayurvedic	:	05
	A.N.M.	:	112
•	No. of Veterinary & Animal Husbandry		
	Veterinary Dispensary	:	06
	L.I. Centre	:	53
	A.I. Centre	:	35
•	No. of Post Offices		
	Sub. Post Office	:	07
	Branch Post Office	:	100
•	Drinking Water Facilities		
	Tube Well	:	3095
	Well	:	118

: 02

ITDA, MALKANGIRI

• Geographical Area : 1790.37 Sq. Kms.

Location : Latitude - 17° 45' - 18° 40'N

Longitude - 81°10'- 82°00'E

Forest Area : 1448 Sq. Kms.
 Density of Population : 199 per Sq. Kms.

No. of Blocks : 07
No. of GPs : 108
No. of Inhabited Village : 878
No. of Uninhabited Village : 50
No. of Household : 102076
Average Household Size : 5

Population (2001 Census)

Total: 4,69,582 (Male-2,34,614 & Female-2,34,968) SC: 98,546 (Male-49,914 & Female-48,632)

ST : 2,84,371 (Male-1,40,837 & Female-1,43,538)



Growth Rate(2001 Census) (in %)

Total: 16.20 SC: 22.60 ST: 14.79

• Literacy Rate (1991 Census) (in %)

Total: 20.04 SC: 33.39 ST: 6.50

Female Literacy Rate (1991 Census) (in %)

Total: 11.69 SC: 20.48 ST: 2.17

Sex Ratio (2001 Census) (in %)

Total: 1001 SC: 974 ST: 1019

Major Tribal Communities : Koya, Paraja, Bhumia,

Kandha, Gadaba, Bonda, Didayi &

Dharua

Major Crops : Paddy, Ragi, Til, Black gram etc.

Soil Types : Black, Sandy and Clay

Mining & Quarry : Black Granite, Bauxite, Limestone,

Mica, Marble & Tin





• Educational Institution SSD Department

High School	:	14
Kanyashram	:	-
Ashram School	:	01
Sevashram	:	45
Residential Sevashram	:	07
School & Mass Education Dept.		
High School	:	045
M. E.	:	083
Primary School	:	795
College	:	006
No. of Financial Institution (Bank)	:	33
No. of Co-operative Organisation		
LAMP	:	80
Weekly Market (Hats)	:	55



No. of Medical Institution

	ito. or mourour mouration		
	Allopathic	:	27
	Homoeopathic	:	02
	Ayurvedic	:	04
•	No. of Veterinary & Animal Husbandry		
	Veterinary Dispensary	:	03
	L.A. Centre	:	24
•	No. of Post Offices		
	Sub Post Office	:	07
	Branch Post Office	:	84
•	Drinking Water Facilities		
	Tube Well	:	491

ITDA, NABARANGPUR

Geographical Area
 Location
 Latitude-19°- 20°N
 Longitude-82° - 83°E

Forest Area : 93,468 Hects.

Density of Population : 184 per Sq. Kms.

No. of Blocks : 10
No. of GPs : 169
No. of Inhabited Village : 890
No. of Uninhabited Village : 17
No. of Household : 216053
Average Household Size : 5

Population (2001 Census)

Total : 9,72,902 (Male - 4,87,718 & Female - 4,85,184) SC : 1,32,787 (Male - 66,961 & Female - 65,826) ST : 5,58,456 (Male - 2,79,224 & Female - 2,79,232)



Growth Rate (2001 Census) (in %)

Total: 20.92 SC: 12.80 ST: 20.61

Literacy Rate (1991 Census) (in %)

Total: 18.62 SC: 23.38 ST: 9.66

Female Literacy Rate (1991 Census) (in %)

Total: 9.01 SC: 12.48 ST: 1.80

Sex Ratio (2001 Census)

Total: 995 SC: 999 ST: 983

Major Tribal Communities : Kandha, Paroja, Gond,

Bhottada

Major Crops : Paddy, Wheat, Sugarcane,

Black gram

Soil Types : Red and Laterite

Mining & Quarry : Granite, Quartz, Iron &

China-clay





Educational Institution SSD Department

High School	:	19
Kanyashram	:	04
Ashram School	:	02
Sevashram	:	43
Residential Sevashram	:	11
School & Mass Education Dept.		
High School	:	66
M. E.	:	320
Primary School	:	1015
College	:	10
No. of Financial Institutions (Bank)	:	29
No. of Co-operative Organisation	:	17
Weekly Market (Hats)	:	128



No. of Medical Institution

Pipe Water

	Allopathic	:	47
	Homoeopathic	:	11
	Ayurvedic	:	19
	ANM Centre	:	228
•	No. of Veterinary & Animal Husbandry		
	Veterinary Dispensary	:	16
	L.I. Centre	:	50
•	No. of Post Offices		
	Sub Post Office	:	10
	Branch Post Office	:	153
	Head Post Office	:	01
•	Drinking Water facilities		
	Tube Well	:	8517
	Well	:	119

: 34

ITDA, RAYAGADA

Geographical Area
 Location
 1790.37 Sq. Kms.
 Latitude-19° - 20°N

Longitude-82° - 83°E

Forest Area : 93,468 Hects.

Density of Population : 199 per Sq. Kms.

No. of Blocks : 4
No. of GPs : 76
No. of Inhabited Village : 1122
No. of Uninhabited Village : 73
No. of Household : 82248
Average Household Size : 4
Population (2001 Census)

Total : 3,57,281 (Male - 1,74,670 & Female - 1,82,611)
SC : 49,858 (Male - 24,710 & Female - 25,148)
ST : 2,29,092 (Male - 1,10,592 & Female - 1,18,500)

• Growth Rate (2001 Census) (in %)
Total: 15.92 SC: 16.03

• Literacy Rate (1991 Census) (in %)

Total: 16.47 SC: 19.07 ST: 8.91

Female Literacy Rate (1991 Census) (in %)

Total: 7.99 SC:7.42 ST: 2.32

Sex Ratio (2001 Census)

Total: 1045 SC: 1018 ST: 1072

• Major Tribal Communities : Kandha (Dangaria Kandha) Saora, Paraja, Jatapu

Major Crops : Paddy, Ragi, Til, Maize,

Black gram

Soil Types : Laterite

Mining & Quarry : Manganese, Bauxite, Graphite,

Quartz and Gemstones.

ST: 16.10







Educational Institution SSD Department

High School : 13
Kanyashram : Ashram School : 05
Sevashram : 24
Residential Sevashram : 11
School & Mass Education Dept.

High School : 033
M. E. : 154
Primary School : 470
College : 05
No. of Financial Institution (Bank) : 64
No. of Co-operative Organisation : 25





• No. of Medical Institution

Allopathic : 26
Homoeopathic : Ayurvedic : -

• No. of Veterinary & Animal Husbandary

Veterinary Dispensary : 05 L.I. Centre : 24

. No. of Post Offices

Sub Post Office : 05
Branch Post Office : 68

• Drinking Water facilities

 Tube Well
 : 2599

 Well
 : 551

 Pipe Water
 : 22

ITDA, GUNUPUR

Geographical Area : 5409.86 Sq. Kms.

Location : Latitude-

Longitude-

Forest Area
 Density of Population
 76,115 Hects.
 72 per Sq. Kms.

No. of Blocks : 07
No. of GPs : 95
No. of Inhabited Village : 1347
No. of Uninhabited Village : 125
No. of Household : 89628
Average Household Size : 4
Population (2001 Census)

Total : 3,88,022 (Male -1,92,530 & Female - 1,96,492) SC : 54,007 (Male - 26,770 & Female - 27,237) ST : 2,23,760 (Male - 1,09,180 & Female - 1,14,580)



Growth Rate (2001 Census) (in %)

Total: 16.67 SC: 12.06 ST: 16.00

• Literacy Rate (1991 Census) (in %)

Total: 33.43 SC: 20.16 ST: 9.08

Female Literacy Rate (1991 Census) (in %)

Total: 21.77 SC: 8.40 ST: 2.74

Sex Ratio (2001 Census)

Total: 1026 SC: 1017 S T :

Major Tribal Communities : Kandha, Saora, Jatapu

Major Crops : Paddy, Ragi, Til, Maize, Black

gram

Soil Types : NAMining & Quarry : NA





Educational Institution SSD Department

High School : 09
Kanyashram : Ashram School : 04
Sevashram : 51
Residential Sevashram : 06
School & Mass Education Dept.

 High School
 : 36

 M. E.
 : 206

 Primary School
 : 577

 College
 : 07

No. of Financial Institution (Bank)
 No. of Co-operative Organisation
 Weekly Market (Hats)
 22



. No. of Medical Institution

Allopathic : 26
Homoeopathic : NA
Ayurvedic : NA
ANM Centre : 66

. No. of Veterinary & Animal Husbandry

Veterinary Dispensary : 08 L.A. Centre : 52

. No. of Post Offices

Sub Post Office : 10
Branch Post Office : 108

• Drinking Water Facilities

Tube Well : 3890
Well : 169
Pipe Water : 11

ITDA, KEONJHAR

Geographical Area 4089.36 Sq. Kms.

Location Latitude - 21°5'N - 21°32'N

Longitude - 84°5'E - 86°5'E

Forest Area 99,943 Hects.

Density of Population 147 per Sq. Kms.

No. of Blocks 07 No. of GPs 158 No. of Inhabited Village 1152 No. of Uninhabited Village 37

No. of Household 146579

Average Household Size Population (2001 Census)

Total: 7,04,950 (Male - 3,53,699 & Female - 3,51,251)

SC : 55,551 (Male - 27,852 & Female - 27,699)

ST : 4,01,798 (Male - 2,01,003 & Female - 2,00,795)

5

Growth Rate (2001 Census) (in %)

Total: 17.31 SC: 17.40 ST: 16.76

Literacy Rate (1991 Census) (in %)

Total: 36.28 SC:43.00 ST:25.28

Female Literacy Rate (1991 Census) (in %)

Total: 21.31 SC:24.32 ST: 11.67

Sex Ratio (2001 Census) (in %)

Total: 993 SC:994 ST:999

Major Tribal Communities : Bathudi, Bhuiyan, Gond, Juang, Kol, Munda, Santal & Sounti

Major Crops : Paddy, Oil seeds, Maize,

Blackgram, Greengram &

Vegetables

: Red in colour and acidic, Black Soil Types

cotton soil

Mining & Quarry : Iron Ores, Manganese Ores,

> Chromites, Quartzite, Bauxite, Gold, Pyrophillite and Limestone









: 42

Educational Institution SSD Department

High School : 11 08 Kanyashram Ashram School Sevashram : 19 Residential Sevashram : 08 School & Mass Education Dept. High School : 177 M. E. 289 Primary School : 790 College : 8

: 46

: 13 : 45

No. of Financial Institution (Bank)

No. of Co-operative Organisation

Weekly Market (Hats)



No. of Medical Institutions

Hospital

	Homoeopathy	:	14
	Ayurvedic	:	20
•	No. of Veterinary & Animal Husbandry		
	Veterinary Dispensary	:	10
	L.I. Centre	:	53
	A.I. Centre	:	29
•	No. of Post Offices	:	213
•	Drinking Water Facilities		

Tube Well : 3523
Well : 244
Pipe Water : 09

ITDA, CHAMPUA

Geographical Area : 1257 Sq. Kms.

Location : Latitude-21°49'N - 22°16'N

Longitude-85°14'E - 85°48'E

Forest Area : 20928 Hect.

Density of Population : 236 per Sq. Kms.
 No. of Blocks : 03

No. of Blocks : 03
No. of GPs : 60
No. of Inhabited Village : 401
No. of Uninhabited Village : Nil
No. of Household : 64604
Average Household Size : 5
Population (2001 Census)

Total : 3,00,589 (Male - 1,51,944 & Female - 1,48,645) SC : 24,956 (Male - 12,611 & Female - 12,345) ST : 1,55,244 (Male - 77,940 & Female - 77,304)



Growth Rate (2001 Census) (in %)

Total: 17.72 SC:15.93 ST: 18.99

• Literacy Rate (1991 Census) (in %)

Total: 35.47 SC:48.73 ST: 24.04

Female Literacy Rate (1991 Census) (in %)

Total: 21.56 SC: 25.62 ST: 12.05

Sex Ratio (2001 Census)

Total: 978 ST: 988 SC: 980

Major Tribal Communities : Bhuyan, Bhumij, Gond, Kol,

Munda, Santal, Sounti &

Bathudi

Major Crops : Paddy, Oil seeds , Maize, Arhar,

Sabai & Vegetables

Soil Types : Red Lateritic, Sandy Loam,

Acidic.

Mining & Quarry : Iron ores & Manganese ores.





: 107

Educational Institution

SSD Department

High School 06 Kanyashram 03 Ashram School 05 Sevashram 03 Residential Sevashram School & Mass Education Dept. High School 70 M. E. 116 Primary School 309 College 8 No. of Financial Institutions (Bank) 42 No. of Co-operative Oragnisation 05

51



Weekly Market (Hats)

. No. of Medical Insitutions

Allopathic

Homoeopathy : 11
Ayurvedic : 06

No. of Veterinary & Animal Husbandry
Veterinary Hospital : 01
Veterinary Dispensary : 04
L.I. Centre : 18
A.I. Centre : 01

No. of Post Offices : 74

• Drinking Water Facilities

 Tube Well
 : 1273

 Well
 : 690

 Pond
 : 426

 Pipe Water
 : 04

ITDA, KUCHINDA

Geographical Area
 Location
 10418 Sq. Kms.
 Latitude-21°44'N

Longitude-44°21'E

Forest Area : 47602 Hects.

Density of Population : 166 per Sq. Kms.

No. of Blocks : 03
No. of GPs : 55
No. of Inhabited Village : 499
No. of Uninhabited Village : 38
No. of Household : 54973
Average Household Size : 4

Population (2001 Census)

Total : 2,41,773 (Male - 1,20,761 & Female -1,21,012)
SC : 29,380 (Male - 14,694 & Female - 14,686)
ST : 1,38,578 (Male - 68,938 & Female - 69,640)



Growth Rate (2001 Census) (in %)

Total: 9.61 SC: 8.49 ST: 10.36

Literacy Rate (1991 Census) (in %)

Total: 41.16 SC: 39.88 ST: 30.81

Female Literacy Rate (1991 Census) (in %)

Total: 26.79 SC: 23.36 ST: 16.62

Sex Ratio (2001 Census)

Total: 1002 SC: 999 ST: 1010

Major Tribal Communities : Kisan, Gond, Munda,

& Oraon

Major Crops : Paddy, Oil seeds, Maize &

Vegetables

Soil Types : Red & Brown soil

Mining & Quarry : N.A.





Educational Institution

SSD Department

•		
High School	:	07
Kanyashram	:	-
Ashram School	:	02
Sevashram	:	05
Residential Sevashram	:	01
School & Mass Education Dept.		
High School	:	60
M. E.	:	97
Primary School	:	351
College	:	09
No. of Financial Institutions (Bank)		21
No. of Co-operative Organisation		09

: 30



Weekly Market (Hats)

No. of Medical Institutions

Pond

Pipe Water

	Allopathic	:	76
	Homoeopathic	:	06
	Ayurvedic	:	05
•	No. of Veterinary & Animal Dispensary		
	Veterinary Dispensary	:	80
	L.I. Centre	:	33
	A.I. Centre	:	11
•	No. of Post Office	:	99
•	Drinking Water Facilities		
	Well	:	851
	Tube Well		1743

: 387

: 03

ITDA, SUNDARGARH

3421.10 Sq. Kms. Geographical Area

Location Latitude-21°45' - 22°32'N

Longitude-83°32' - 84°45'E

Forest Area 78588 Hects. **Density of Population** 184 per Sq. Kms.

No. of Blocks 09 No. of GPs 136 732 No. of Inhabited Village No. of Uninhabited Village 14 No. of Household 42531 Average Household Size Population (2001 Census)

> Total: 6,30,139 (Male - 3,15,571 & Female - 3,14,568) (Male - 32,288 & Female - 32,563) SC : 64,851 ST : 4,00,959 (Male - 1,99,481 & Female - 2,01,478)



Growth Rate (2001 Census) (in %)

Total: 12.99 SC: 14.96 ST: 15.81

Literacy Rate (1991 Census) (in %)

Total: 43.65 SC:39.79 ST: 36.99

Female Literacy Rate (1991 Census) (in %)

Total: 29.47 SC: 24.03 ST: 24.02

Sex Ratio (2001 Census)

SC:991 ST: 1010 Total: 997

Major Tribal Communities : Oraon, Kisan, Khadia,

Bhuyan, Gonda, Munda

Major Crops Paddy, Wheat, Ragi, Greengram,

> Mustard, Niger, Ginger, Til Horsegram, Groundnut, Arhar

Soil Types Black & red soil, sandy soil.

Mining & Quarry Coal, Lime stone, Iron ore.





Educational Institution SSD Department

High School : 17
Kanyashram : 01
Ashram School : 05
Sevashram : Residential Sevashram : 03

Residential Sevashram : 03

School & Mass Education Dept.

High School : 114

M. E. : 298

Primary School : 651

College : 022

No. of Financial Institution (Bank) : NA

No. of Co-operative Organisation : 24

Weekly Market (Hats) : 239



. No. of Medical Institution

Allopathic : 237
Homoeopathic : 11
Ayurvedic : 15

No. of Veterinary & Animal Husbandry

Veterinary Dispensary : 14
L.I. Centre : 61
No. of Post Office : 205

Drinking Water Facilities

Tube Well : 5923
Well : 42
Pipe Water : 131

ITDA, BONAI

• Geographical Area : 2322 Sq. Kms.

Location : N.A.

Forest Area : 66,602 Hect.
 Density of Population : 119 per Sq. Kms.

No. of Blocks : 04
No. of GPs : 55
No. of Inhabited Village : 574
No. of Uninhabited Village : 22
No. of Household : 62380
Average Household Size : 4
Population (2001 Census)

Total : 2,77,001 (Male - 1,39,336 & Female - 1,37,665) SC : 20,874 (Male - 10,321 & Female - 10,553) ST : 1,87,471 (Male - 93,886 & Female - 93,585)



Growth Rate (2001 Census) (in %)

Total: 13.90 SC:22.40 ST:15.20

Literacy Rate (1991 Census) (in %)

Total: 39.62 SC:43.61 ST: 29.99

Female Literacy Rate (1991 Census) (in %)

Total: 25.42 SC:27.63 ST:15.74

Sex Ratio (2001 Census)

Total: 992 SC: 995 ST: 993

Major Tribal Communities : Bhuyan, Kisan, Oraon.

Gond, Kolha & Mundary

Major Crops : Paddy, Mustrad, Niger

Soil Types : Red Soil, Laterile origin & Rocky

Mining & Quarry : Iron Ore





• Educational Institution SSD Department

High School	:	04		
Kanyashram	:	03		
Ashram School	:	03		
Sevashram	:	32		
Residential Sevashram	:	01		
School & Mass Education Dept.				
High School	:	57		
M. E.	:	73		
Primary School	:	340		
College	:	05		

NA

: 13

: NA



No. of Financial Institution (Bank)

No. of Co-operative Organisation

• Weekly Market (Hats)

• No. of Medical Institution

Allopathic : 100
Homoeopathic : 04
Ayurvedic : 09

No. of Veterinary & Animal Husbandry
Veterinary Dispensary : 08

L.I. Centre : 08

A.I. Centre : 08

No. of Post Office : 74

• Drinking Water Facilities

Tube Well : 2424
Piper Water : 12

ITDA, PANPOSH

Geographical Area : 1840.2 Sq. Kms.

Location : Latitude-22°0' & 23°30'N

Longitude-84°25' & 84°7'E

Forest Area : 18,333 Hects.
 Density of Population : 276 per Sq. Kms.

No. of Blocks : 04
No. of GPs : 71
No. of Inhabited Village : 386
No. of Uninhabited Village : 5
No. of Household : 76466
Average Household Size : 5
Population (2001 Census)

Total : 3,78,195 (Male-1,91,777 & Female-1,86,418) SC : 22,770 (Male-11,455 & Female-11,315) ST : 2,41,993 (Male-1,21,061 & Female-1,20,932)



Growth Rate (2001 Census) (in %)

Total: 44.40 SC: 36.49 ST: 32.65

Literacy Rate (1991 Census) (in %)

Total: 43.94 SC: 32.59 ST: 36.16

Female Literacy Rate (1991 Census) (in %)

Total: 30.23 SC:18.32 ST:23.68

Sex Ratio (2001 Census)

Total: 972 SC: 988 ST: 999

Major Tribal Communities : Bhuyan, Kisan, Oraon.

Gond, Kolha & Mundary

Major Crops
 Soil Types
 Laterile, Sandy Loam

Mining & Quarry : Dolomites, Limestone,
Khondalite & Chomockite rocks.





Educational Institution SSD Department

High School: 04Kanyashram: 02Ashram School: 03Sevashram: 18Residential Sevashram: 00

School & Mass Education Dept.

High School : 49

M. E. : 120

Primary School : 382

College : 04

No. of Financial Institution (Bank) : 16

No. of Co-operative Organisation : 07

Weekly Market (Hats) : NA



. No. of Medical Institutions

Allopathic : 25

. No. of Veterinary & Animal Husbandry

Veterinary Dispensary : 05
L.I. Centre : 25
A.I. Centre : 23
• No. of Post Offices : 70

. Drinking Water facilities

 Tube Well
 : 9204

 Well
 : 377

 Pipe Water
 : 24



Scheduled Castes & Scheduled Tribes Research and Training Institute CRPF Square, Bhubaneswar-751003

Web site -scstrti.in,

E mail - scstrti@yahoo.co.in,

Telephone - 0674-2563649 / 2561635

Designing & Printing - Capital Business & Service Consultancy, B-51, Saheed Nagar, Bhubaneswar, Ph.: 0674 - 2545484